

11-30, 11-32, 11-34 McBride Street, Far Rockaway, NY 11691



Three 3-Story Semi-Attached Multifamily Buildings | 9 Units | Delivered Vacant

11-30, 11-32, 11-34 McBride Street



3 BUILDINGS



2023 YEAR BUILT



9 TOTAL UNITS



 $9,274.50 \pm 100$



76' x **123'** LOT DIMENSIONS (IRR)



\$26,533 PROPERTY TAX



9.00%
PROFORMA CAP RATE



\$430 PRICE PER SQ. FT.

EXECUTIVE SUMMARY

Besen Partners, as exclusive agent for Ownership, is pleased to offer for sale 11-30 McBride Street, Far Rockaway, NY 11691 (the "Property") located in the Far Rockaway neighborhood of Queens.

Built in 2023, this new construction property consists of three 3-story semi-attached multifamily buildings built on 3 lots totaling 9,275± SF. There are 9 free market units consisting of (4) 4-bedroom, (4) 3-bedroom and (1) 2-bedroom. The property is zoned R5 and located within a qualifying opportunity zone. The property will be delivered vacant. A few blocks away from the Far Rockaway [A] subway station. Seller expects to obtain TCO by 1st quarter 2024.

Asking Price: \$4,400,000 reduced to \$3,975,000





FAR ROCKAWAY, QUEENS 11-30, 11-32, 11-34 McBride Street

PROPERTY OVERVIEW

PROPERTY OVERVIEW						
Address:	11-30 McBride Street	11-32 McBride Street	11-34 McBride Street			
Neighborhood:	Far Rockaway	Far Rockaway	Far Rockaway			
Block / Lot:	15711-21	15711-120	15711-20			
Year Built:	2023	2023	2023			
Lot Dimensions:	27.88' x 123.06'	19.81' x 117.5'	27.88' x123.06'			
Lot Sq. Ft.:	3,358±	2,329±	3,358±			
Building Class:	Three Families (C0)	Three Families (C0)	Three Families (C0)			
Building Dimensions:	19.67' x 52'	20' x 52'	19.67' x 52'			
Building Sq. Ft.:	3,087±	3,087±	3,087±			
Layout:	(2) 4-Bed & (1) 3-Bed	(2) 3-Bed & (1) 2-bed	(2) 4-Bed & (1) 3-Bed			
Tax Class:	1	1	1			
Zoning:	R5	R5	R5			
Opportunity Zone:	Yes	Yes	Yes			

BUILDING OVERVIEW

HOUSE	#11-30	#11-32	#11-34	TOTAL
1 st Floor	1,023.50 SF	1,032.50 SF	1,023.50 SF	3,079.50 SF
2 nd Floor	1,032.50 SF	1,032.50 SF	1,032.50 SF	3,079.50 SF
3 rd Floor	1,032.50 SF	1,032.50 SF	1,032.50 SF	3,079.50 SF
TOTAL FLOOR AREA	3,088.50 SF	3,097.50 SF	3,088.50 SF	9,274.50 SF



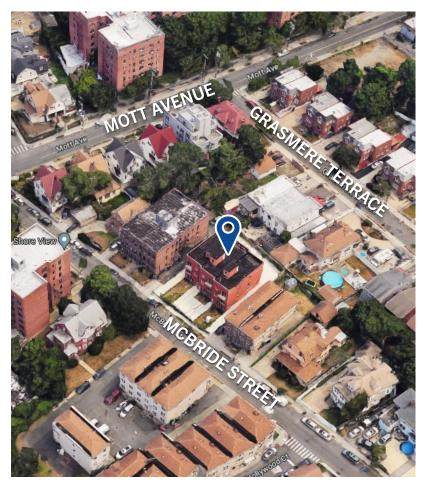
REVENUE	AMOUNT
Residential Income	\$438,000
PROJECTED GROSS INCOME	\$438,000

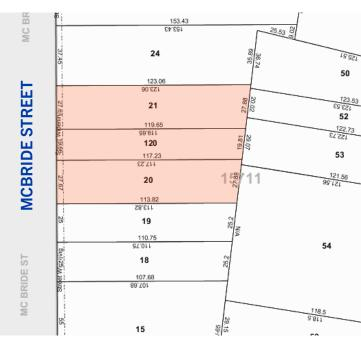
OPERATING EXPENSES (PROJECTED)				
Property Taxes (2023-2024)	\$26,553			
Insurance (\$1,000/unit)	\$9,000			
Water & Sewer (\$1,100/unit)	\$9,900			
Gas - Heat (\$300/room)	\$14,400			
Common Area Electric (\$0.25/sf)	\$2,300			
Management/Payroll (3% of GI)	\$13,000			
Repairs & Maintenance / Administrative	\$5,000			

NET OPERATING INCOME \$357,900

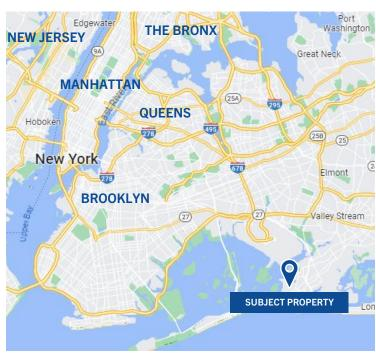
TOTAL OPERATING EXPENSES

\$80,100



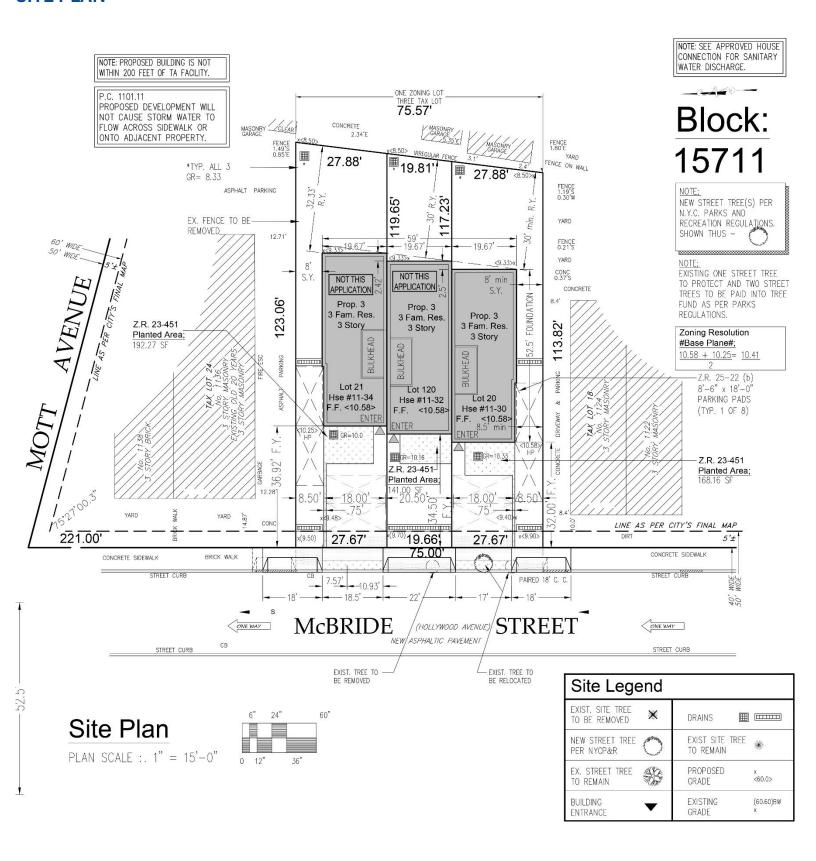








SITE PLAN



11-30, 11-32, 11-34 McBride Street

PROJECTED RENT ROLL

HOUSE	FLOOR	LAYOUT	PROJECTED RENT	SQ. FT.
#11-30	1 st	3-Bed	\$3,500	1,023.50±
#11-30	2 nd	4-Bed	\$5,000	1,032.50±
#11-30	3 rd	4-Bed	\$5,000	1,032.50±
#11-32	1 st	2-Bed	\$2,500	1,032.50±
#11-32	2 nd	3-Bed	\$3,500	1,032.50±
#11-32	3 rd	3-Bed	\$3,500	1,032.50±
#11-34	1 st	3-Bed	\$3,500	1,023.50±
#11-34	2 nd	4-Bed	\$5,000	1,032.50±
#11-34	3 rd	4-Bed	\$5,000	1,032.50±

MONTHLY TOTAL: \$36,500 9,274.50±

ANNUAL TOTAL: \$438,000



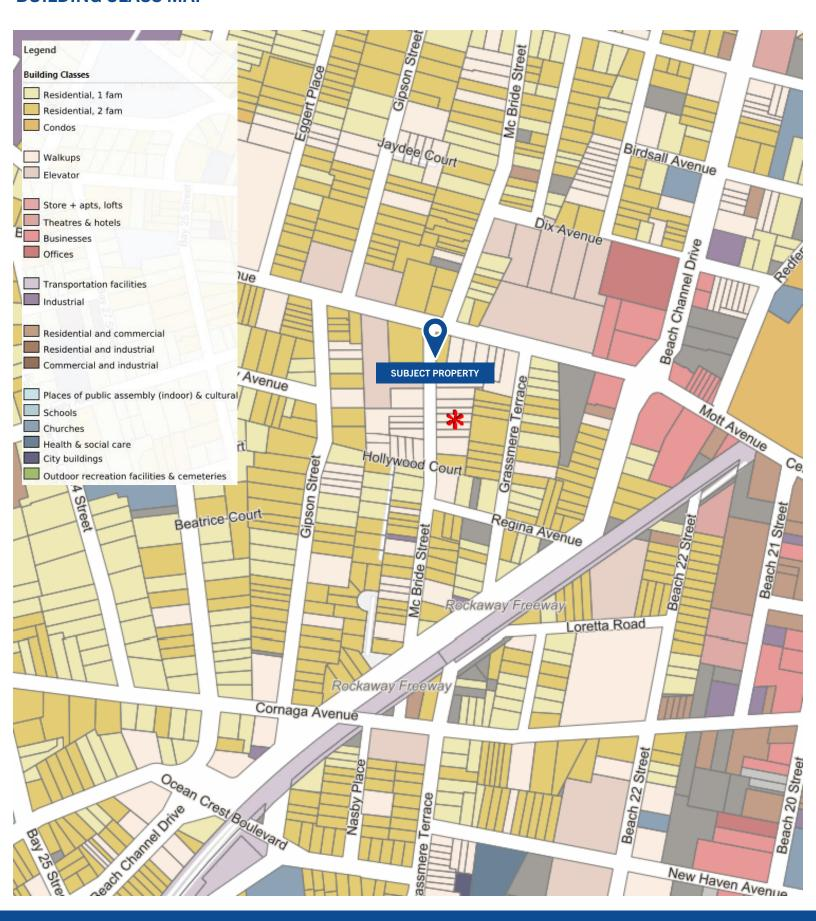
11-30, 11-32, 11-34 McBride Street

LOCATION MAP





BUILDING CLASS MAP



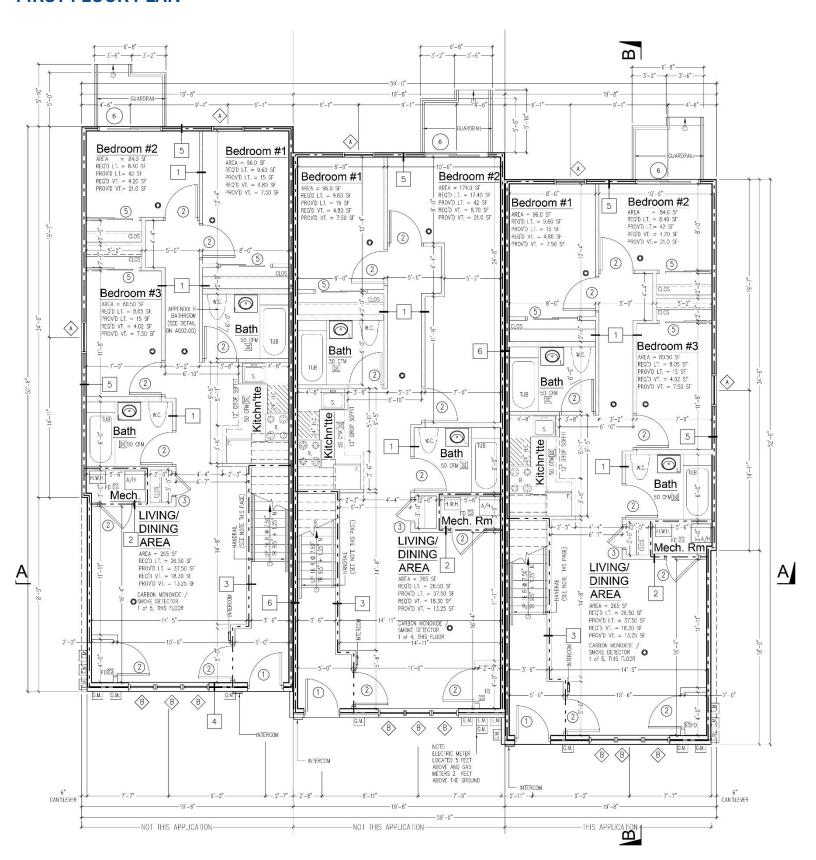
11-30, 11-32, 11-34 McBride Street

OPPORTUNITY ZONE



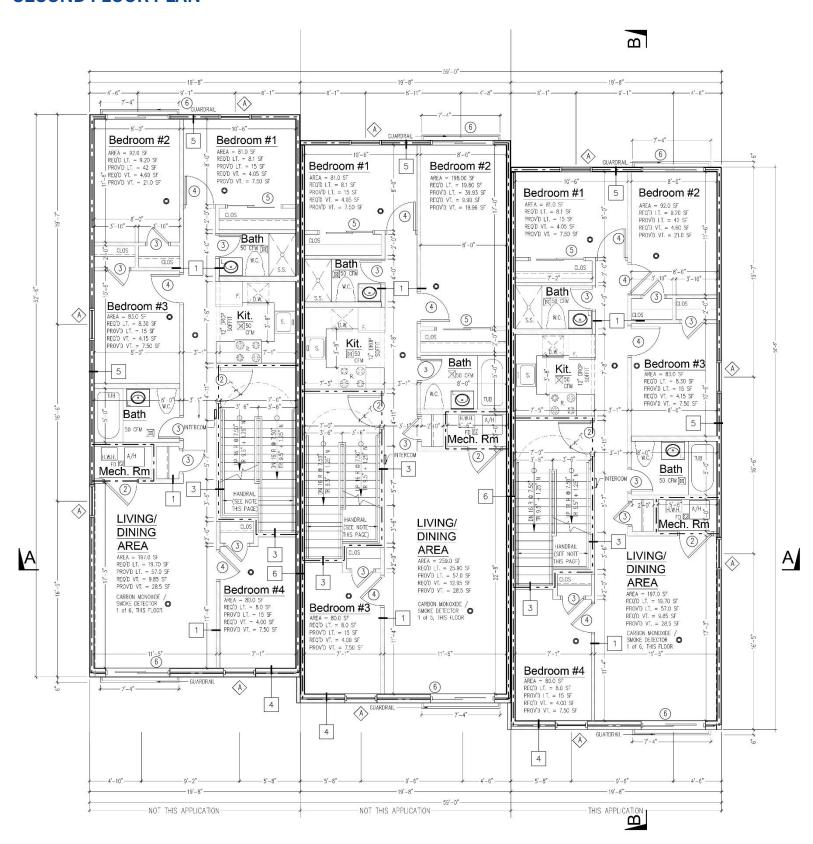


FIRST FLOOR PLAN



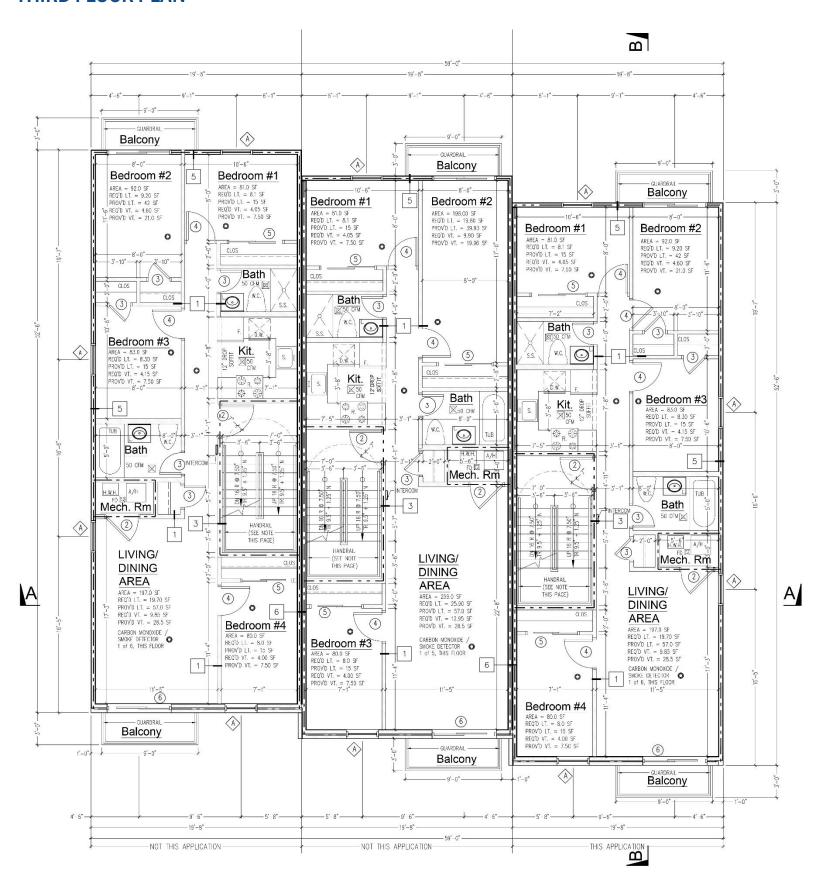


SECOND FLOOR PLAN



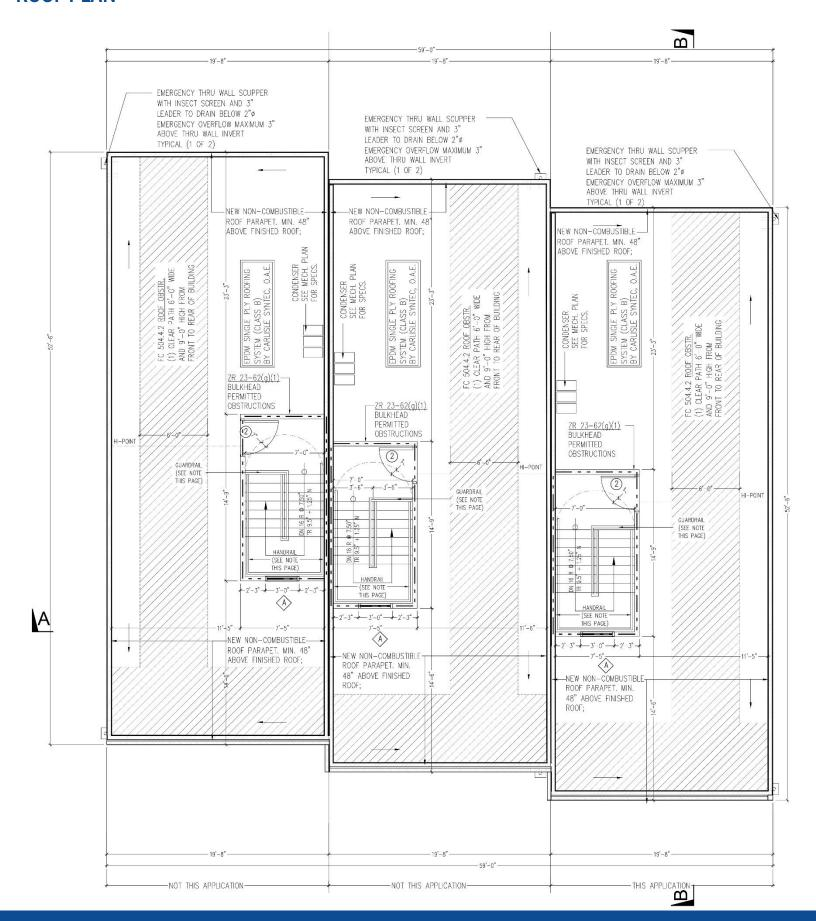


THIRD FLOOR PLAN



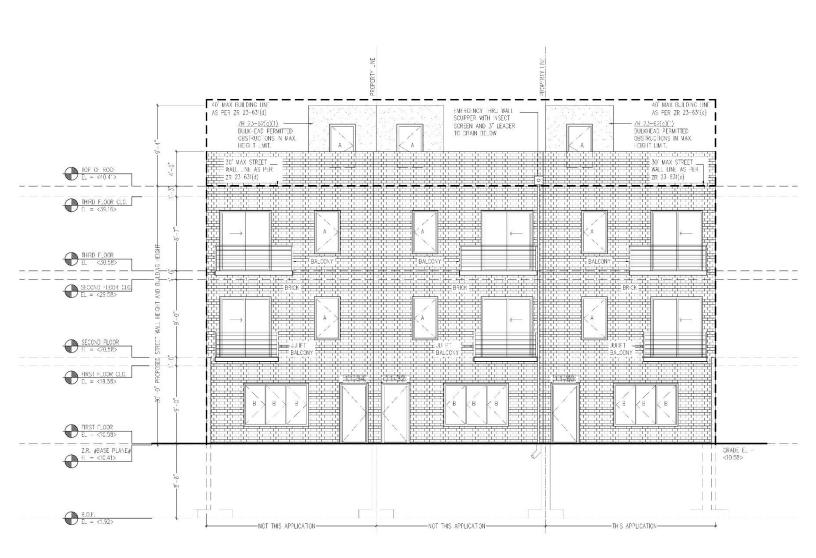


ROOF PLAN



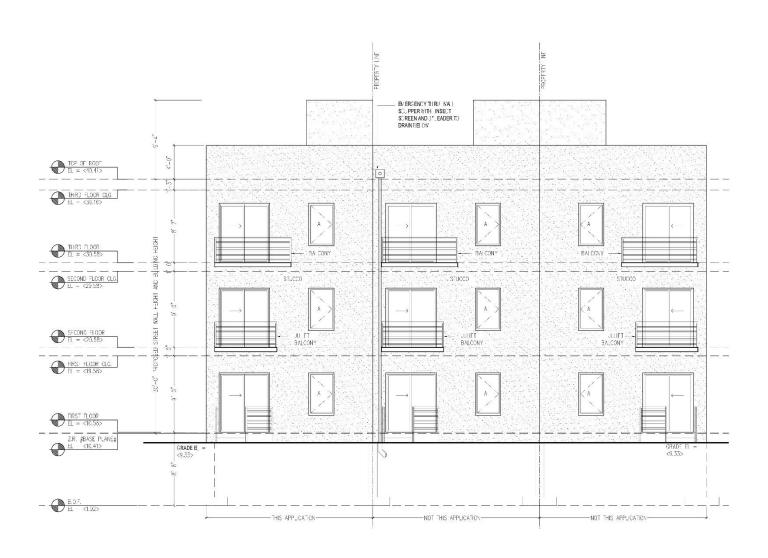
11-30, 11-32, 11-34 McBride Street

FRONT ELEVATION





REAR ELEVATION



FAR ROCKAWAY, QUEENS

Far Rockaway is a neighborhood on the eastern part of the Rockaway peninsula in the New York City borough of Queens. It is the easternmost section of the Rockaways. The neighborhood extends from Beach 32nd Street east to the Nassau County line. Its southern boundary is the Atlantic Ocean; it is one of the neighborhoods along Rockaway Beach.

Far Rockaway is located in Queens Community District 14 and its ZIP Code is 11691. It is patrolled by the New York City Police Department's 101st Precinct.

The Far Rockaway Beach Bungalow Historic District recognizes an area with a distinct character. This and individual properties, such as the Russell Sage Memorial Church, Trinity Chapel, and United States Post Office are listed on the National Register of Historic Places.



With its nearby beach, Far Rockaway attracted tourists and vacationers from the other boroughs. Bungalows were the homes of choice for many residents who lived in Far Rockaway. The railroad abandoned the Rockaway Beach Branch in 1950 because of the shift of many people to driving private cars. In addition, this destination had to compete with the many others that people were visiting by car and air travel, which created access to even more distant destinations and heightened competition for travel dollars.

As the neighborhood's heyday as a resort community declined in the 1950s, the city built substantial numbers of public housing developments to try to replace substandard housing after World War II. Bungalows and other residential housing were converted to year-round use for low-income residents. Some bungalows were used as public housing.[13][14] The 1970s New York City budget crisis had a negative effect on the provision of social services, and problems of poverty, unemployment and drug use increased in this area.

In September 1984, residents founded the Beachside Bungalow Preservation Association to "improve the quality of the Far Rockaway community through preservation, education, and cultural programs". The organization donated a collection of materials highlighting its history, correspondence, and activities to the Queens Library Archives in 2008.



Far Rockaway is served by the following transportation services:

- The New York City Subway's IND Rockaway Line (A train), which has a terminal at Mott Avenue.
- The Far Rockaway terminal station for the Long Island Rail Road's Far Rockaway Branch. The branch had been part of a loop with service along the existing route, continuing through the Rockaway Peninsula and crossing on a trestle across Jamaica Bay through Queens, where it reconnected with other branches. Frequent fires and maintenance problems led the LIRR to abandon the Queens portion of the route. The city acquired this to develop the IND Rockaway Line.
- MTA Regional Bus Operations: Q22, Q113, Q114, QM17
- Nassau Inter-County Express: N31, N32, N33. Unlike other NICE routes in Queens, these buses operate open-door in Far Rockaway, meaning customers can ride these buses wholly within the neighborhood without going to Nassau County.



11-30, 11-32, 11-34 McBride Street, Far Rockaway, NY 11691



EXCLUSIVE CONTACTS:

Anudeep Gosal
Director
(646) 604-7020
agosal@besenpartners.com

Ronald H. Cohen Chief Sales Officer (646) 424-5317 rcohen@besenpartners.com Paul J. Nigido Senior Financial Analyst (646) 424-5350 pnigido@besenpartners.com BESEN PARTNERS 13 W 38TH Street New York, NY 10018 www.besenpartners.com

Although all information furnished regarding property for sale, rental or financing is from sources deemed reliable, no express representation is made nor is any implied as to the accuracy thereof and is subject to error, omissions, change of price, rental or other conditions, prior sale, rental or financing or withdrawal without notice. No warranties or representations are made as in the condition of the property of any hazards contained therein nor are any implied. Rendering pictured in offering materials is not specifically approved for referenced development site. Buildable square footage is subject to verification by purchaser's own architect and/or zoning attorney.